DIRECTIONS TO CAMP TOWANDA

METROPOLITAN NY APPROACHES

(A) NEW YORK THRUWAY > INTERSTATE 84 ***Suggested Route***

- 1. NY Thruway North (87) to Exit 16, Harriman
- 2. Rt. 17 West towards Middletown for 17 miles to Exit 121
- 3. Rt. 84 West towards Port Jervis/Scranton for 40 miles to Exit 30, Blooming Grove, Pennsylvania.
- 4. Make right off Rt. 84 ramp onto 402 North towards Lake Wallenpaupack. When 402 ends (4 miles) make left onto Rt 6 West.
- 5. Stay on Rt .6 through Hawley and into Honesdale.
- 6. Rt. 6 is also Church St. in Honesdale, follow it and pass park on right, cross bridge and turn left as you come to traffic lights in front of Wayne Hotel.
 - *Please note Main St. and Church St. are now one way roads in town. Your GPS may not know this!
- 7. Then make right at light onto Main St. (it stops being one way) and follow signs to 191 North.
- 8. Stay on 191 for 5 miles, make left at the Camp Towanda sign onto Niles Pond Road. There is also a small white sign on right that says 'SR 4019'.
- 9. Then a quick right, following the Niles Pond Road and Camp Towanda signs. Three miles to camp! (Approximately 2.5 hours form G. Washington Bridge)

C · A · M · P TOWANDA

Camp Towanda

700 Niles Pond Rd

Honesdale, PA 18431

570-253-3266

(B) ROUTE 17

- 1. NY 17 North/West to Exit 104 going west on 17B to Monticello Raceway.
- 2. Follow 17B to Fosterdale, 17B turns right, BUT you continue straight (becomes Rt 114).
- 3. At stop sign, go diagonally across scenic byway 97, to bear right to continue on Rt.114.
- 4. Go under the railroad trestle, cross the Delaware River. Welcome to Pennsylvania! Rt. 114 becomes PA 371.
- 5. Stay on 371 for at least 10 miles, cross over 191, then after another 1- miles, look for the CAMP TOWANDA sign on the left.
- 6. Make left onto Niles Pond Road (SR 4019), 2- miles to CAMP!

(C) ROUTE 80 WESTBOUND

- 1. Rt. 80 West to Sparta Exit (NJ 15).
- 2. North on 15 to US 206 and go straight ahead on 206 to the Delaware River Bridge in Montague.
- Cross the bridge & go on US 6 West to 84 West to Exit 30 Blooming Grove, Pennsylvania.
- 4. Follow directions from 'A', Step '4' above.

(D) NEWARK AIRPORT

 Garden State Parkway North to NY Thruway North/West, then follow from Route 'A', Step '1' above.

SOUTHERN APPROACHES

(E) ROUTE 80 EASTBOUND

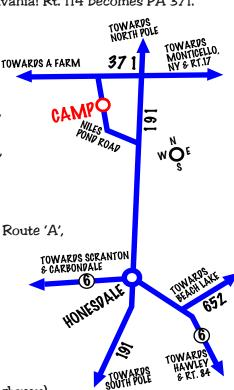
- 1. 80 East to 81 North toward Scranton, PA. to Rt. 6
- 2. Rt. 6 East, then follow from "F", step "3" below.

(F) PENNSYLVANIA TURNPIKE NORTHEAST EXTENSION

- 1. Take the NE Extension to the PA Turnpike toward Scranton.
- 2. Just past Scranton, Pick up Rt. 6 East on the right (Scranton-Carbondale Highway).
- 3. Stay on Rt 6 into Honesdale.
- 4. Turn left at the light in Honesdale onto Main Street and then pick up 191 North.
- 5. Follow directions from 'A', Step '9' above.

(G) RT. 22-STROUDSBURG-MARSHALL'S CREEK

- 1. Rt. 22 East around Allentown into Rt 33 North into Rt 209 through Stroudsburg & Marshall's Creek.
- 2. US 209 North until PA 402 North.
- 3. 402 North about 30 miles passing over Rt 84.
- 4. Follow directions from Route 'A', Step '4' above.



"Better then GPS!

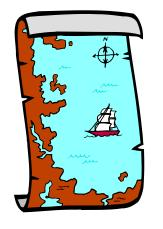
'Old School' written directions!"

DIRECTIONS

TO CAMP

WARNING!!!

If you are following your GPS make sure you DON'T avoid dirt roads because camp is on one! Also, we suggest comparing the GPS directions to the written ones provided.



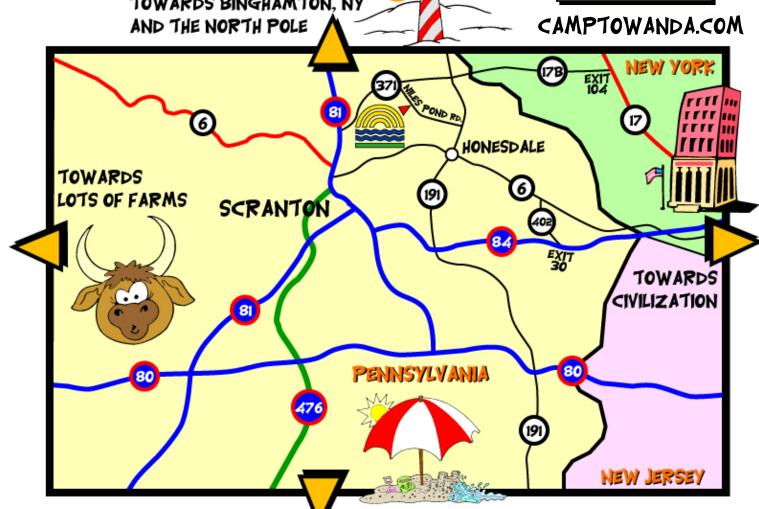
CAMP TOWANDA

700 Niles Pond Rd Honesdale, PA 18431 570-253-3266

North Pole



TOWARDS BINGHAMTON, NY



TOWARDS FLORIDA